

ISSN 2348 - 8034 Impact Factor- 5.070

GLOBAL JOURNAL OF ENGINEERING SCIENCE AND RESEARCHES EFFECT OF EXISTING LANDUSE ON CRIME OF JALANDHAR COMMISSIONERATE (CITY-1)

Harcharan Singh¹ & Baljit Kaur²

¹(GIS Specialist and Urban Planner), Alumni, GRD School of Planning, GNDU, Amritsar ²(M.Tech CSE from DAV University, Jalandhar)

ABSTRACT

The study of crime analysis or criminology with existing land use in the specific area like as Jalandhar Commissionerate with the help of GIS technology has vital role in the research of effect of physical environment and land use in crime. Up to now, mainly most of the periodically theories and researches are concentrated on the places, surrounding environment and existing built-up especially during crime studies and researches to find out the root causes of the occurrences of criminal activities in specific crime hotspot areas. The crimes committed by the offenders are differently studied as according to the effect of their different use of existing land and different built ups in the specific cities and locations. Like as the crimes related to theft and robberies are mainly occurred or committed in the streets of the cities with no dead ends and the drug addiction crimes are mainly committed by the peoples usually in agriculture lands near the urban settlements, Open spaces and vacant plots are present at particular distance from the high or medium density areas. Jalandhar city is mainly said as the heart of the Punjab or NRI city of Punjab, but due to the current scenario of crimes in Jalandhar city which effect badly the beauty of the city, there is an important need to be focus on their solution findings with different angle or with technical eye by searching out the relationship in existing land use of each police station (jurisdiction) with their analyzed crime rate.

Keywords: Google Earth, QGIS (Open Source), Crime data from Jalandhar Commissionerate and MS Office.

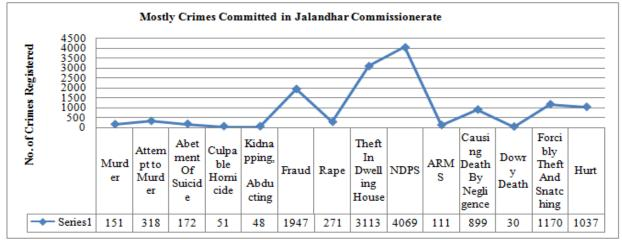
I. INTRODUCTION

Crime is describing as the social problem and which affect the society in several ways. There are many theories, which are mainly helps the police and public to control the crimes faster, which will be very helpful for the safety and security of the peoples. According to ShyamVaran Nath [3], about 10% of criminals commit more than 50% of crimes. The increasing rate of crimes affect negative on the economic development of any specific Region/City or State etc. by bring down the economic progress activities. The police department can better control the crime rate by using the knowledge from information technology like as GIS (Geographic Information System) with GI Science, Remote Sensing data and other IT techniques etc. and finding their root causes in relationship with its physical environment of the surrounding area and type of land uses also. Mainly in Jalandhar Commissionerate the Police department can adopt the new technologies and services by information technology to turn the police department into better Smart Police and can use their power to reduce crime and target the offenders [4]. The existing scenario of the crime rate of Jalandhar Commissionerate is high in case of some special cases like as NDPS, Theft cases, Fraud cases, Attempt to murders and Hurt cases as shown in line graph 1, and the trends of crime in Jalandhar Commissionerate (City 1) are shown in the line graph 3, from the 2010, when the Jalandhar Commissionerate was formed first time up to December 2017, accordingly which the crime rate was high in the years of 2014, 2015 and 2016 in Jalandhar Commissionerate City 1. This increasing rate of crimes (especially some specific crimes as mentioned in line graph 1) are the big challenge for the Police department of Jalandhar Commissionerate and the department is work with their every possible effort to control these kinds of repetition of crimes in specific areas of Jalandhar by finding their appropriate solutions.





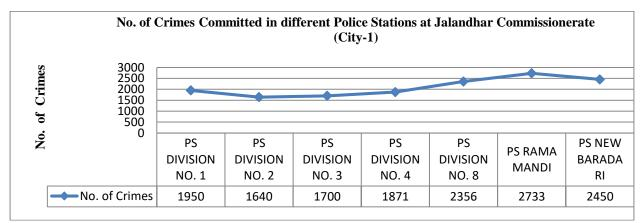
ISSN 2348 - 8034 Impact Factor- 5.070



Line Graph 1:-Most No. of case registered (with repetition) in Jalandhar Commissionerate (From Feb 2010 to Dec 2017).

Source: - Primary Calculation from Jalandhar Commissionerate Data.

Mainly the opportunities of crimes are no more consistently nor haphazardly formulated in time and space. By which, crime surveyors and mapping experts can decipher the various types of geospatial patterns, land use effects and markings for an exceptional consideration of the opportunities of geographical role, along with permissive efficient solutions for crime prevention are related to specific areas. The emerging of new GIS technology of crime mapping has new evolution for geospatial criminology and the importance of area/place as one of the keystone for imperative to a consideration of crime and criminality. This research mainly analyses the effect of the existing land use on crime or crime related activities happened in the specific areas of Jalandhar Commissionerate City 1 last from 7-8 years (from the date of formation of Jalandhar Commissionerate). It also takes some assumptions in their surrounding work environment in any specific area by link the neighborhood zone and street block physical features with crime, fear of crime, and other related analyzed data of crime. There are many types of crimes, which mainly occurs in some specific areas with repetition or again and again, which are mainly due to the surrounding environment of that specific place or region or their existing land use. So in this study we mainly focus on the relationship of the crimes occurred in the specific regions or places of the jurisdictions of each police station in Jalandhar Commissionerate City 1 with its existing land use. There are mainly some major sets of physical features, which effect the particular activity in any area or place like as urban design or block layout, land use and circulation patterns, resident-generated territorial features, and physical deterioration. In this paper we try to analyses some these kinds of physical features separately [7].



Line Graph 2:-Number of crimes committed in different PS at Jalandhar Commissionerate City-1(Feb. 2010 to Dec2017).

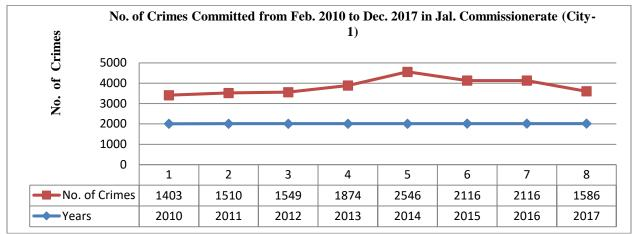
Source: - Primary Calculation from Jalandhar Commissionerate Data





ISSN 2348 - 8034 Impact Factor- 5.070

Mainly the mostly crimes committed in Jalandhar Commissionerate with repetition from last 7-8 years are to be shown in Line Graph 1, which includes the heinous crimes as well as the non-heinous crimes. The numbers of crimes occur in Jalandhar Commissionerate (City-1) in each Police station by its Police Station jurisdiction wise is shown in above line graph 2.



Line Graph 3:-No. of crimes committed in different Years at Jalandhar Commissionerate City-1(Feb 2010 to Dec 2017).

Source: - Primary Calculation from Jalandhar Commissionerate Data.

The different numbers of crimes occur in Jalandhar Commissionerate (City-1) in each Police station in each year (from Feb. 2010 to Dec. 2017) is shown in line graph 3.

- **1.1 AIM OF STUDY: -** To proof the relationship between the existing land use and crime rate of different areas in Jalandhar Commissionerate.
- **SCOPE:** To determine the crime hotspots and availability of land uses along with its relationship and the area according to the type of crime hotspots and determine the factors that affect the crime and criminal activities.
- **1.3 LIMITATIONS:** Land use is preparing by using QGIS software and Google earth include primary survey by the group members, so it can be possible that some errors may be found in the existing land use maps. This is only a tentative land use for research purpose only without any legal authenticity in it.
- **1.4 STUDY AREA:** Jalandhar Commissionerate System came into existence in Jalandhar city on 15th Feb 2010. Administratively Jalandhar Police Commissionerate is divided into 14 regular police stations and 2 special Police stations i.e. women police station and NRI police station. In Jalandhar Commissionerate City-1 Zone, there is existing seven police stations i.e. Division-1, Division-2, Division-3, Division-4, Division-8, Navi Baradari and Ramamandi area.

The location of Jalandhar Commissionerate is shown as under:-





ISSN 2348 - 8034 Impact Factor- 5.070

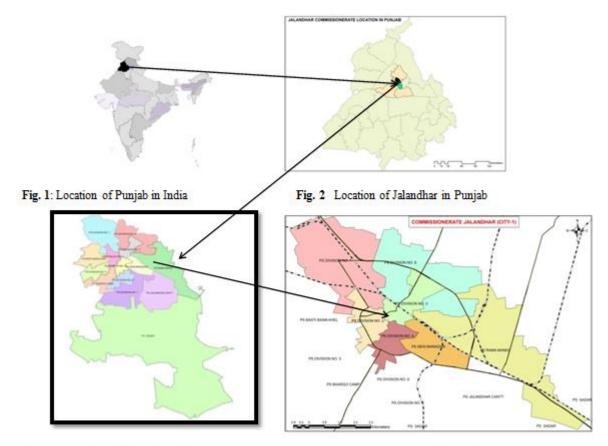


Fig. 3: Base Map of Jalandhar Commissionerate

Fig 4.Base Map of Jalandhar Commissionerate (City-1).

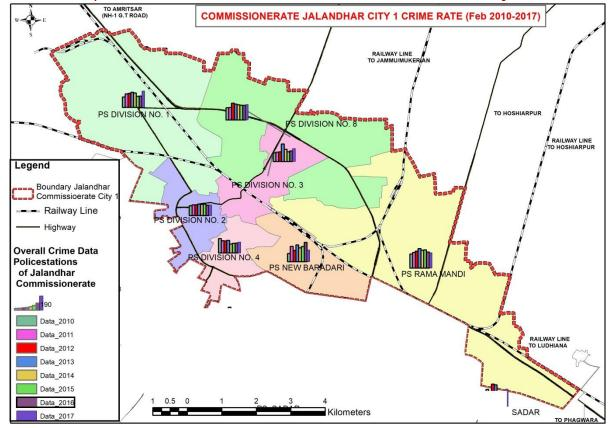
II. FACTORS THAT INFLUENCE CRIME IN JALANDHAR COMMISSIONERATE (CITY-1)

All the variables that can affect crime, particularly those that have nothing to do with police, need to be understood. For instance, the link between unemployment and crime is a long-standing discussion. Education was also discovered to decrease crime, particularly early childhood education (Yoshikawa 1995). Even debit cards were introduced as money replacements to decrease the quantity of criminal activity (Wright *et al* 2014) because by this person use to take less money in cash with him or herself, which basically reduces their loss after theft of their wallets by the offenders on public spaces or during travelling through public vehicles [10]. Specific areas with highest rate of unemployment in the youth like as Division no. 1, Rama Mandi area and Division no. 4 area has highest rate of crime in it. Areas with highest rate of alcoholic sale and sale of other types of narcotic drugs also influence the crime in that specific area like as area of Div. no. 2, Div. no. 4, Div. no. 8 and Rama Mandi also. The crimes basically have their different trends in each jurisdiction of police station area depends upon various root causes existed in that specific areas. The trends of crimes in each police station in Jalandhar Commissionerate City 1 are shown in Map 1 as below:





ISSN 2348 - 8034 Impact Factor- 5.070



Map 1: Trends of crime in Jalandhar Commissionerate City 1 (From Feb. 2010 to December 2017)

Source: - Google Earth and Know Your App.

2.2. Categories of crimes

Table 1. Categories of crimes

Sr. No.	Category of Crime	Types of Crime
1.	Crime against Property	House-Breaking, Robbery, Theft, Shoplifting, Motor Vehicle Theft, Armed Robbery, Malicious Injury to property (MIP).
2.	Crimes against People	Rape, Common Assault, Assault to cause grievous bodily harm, Theft under false pretenses.
3.	Drug related Crimes	Trading, Possession of illegal substances: e.g.; dagga (marijuana), cocaine, heroin etc.
4.	Crimes against public order	Public disturbances, Public indecency, gambling

Source: [9]

2.3. Types of policing mechanisms responding to the crimes are:

- a. City Thana Police
- b. Sadarthana Police
- c. Chowki units
- d. CIA
- e. Defence /security
- f. Patrolling force (Car and Bikes i.e. PCR)
- g. Mukhbir (Human being as Source of information)





ISSN 2348 - 8034 Impact Factor- 5.070

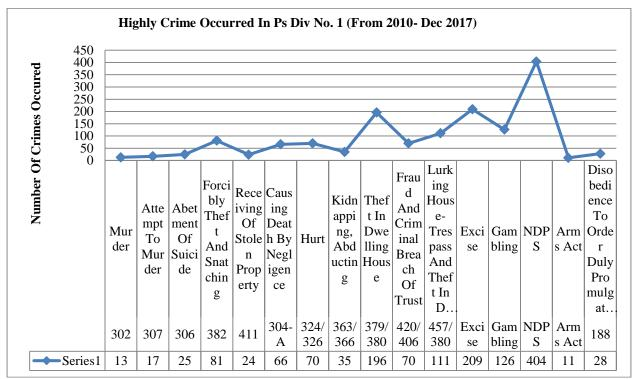
III. INTEGRATED LAND USE OF POLICE STATION BOUNDARY AND CRIME

3.1. Police station division no. 1:-

The PS Div No. 1 is situated at North-North West direction as geographical direction on Jalandhar Commissionerate Map.It mainly covers the areas like as Gandhi Nagar and Ravidas nagar etc. In this area the residential area is more, which is near to 51 % of total area. The vacant area is present in between the residential areas which is mainly near to 7 % (shown in Map 2) and Open spaces (Parks and open areas) covers mainly 1 % area only. Commercial Land use covers mainly 6% from total area and 10 % area is covers with Defence land (Army area). The mainly crimes were committed in area under PS Div no. 1 were low in 2010 but high in 2014 (Shown in line graph no. 4). The most of the crime activities committed in this area is hurt (323/324), Theft in dwelling units (379/380), causing death by negligance (304-A), Gambling and NDPS (related to drugs).

3.1.1. Analysis: Division 1 is situated in Northern part of Jalandhar,

a. Non-conforming Land uses together: Here Industrial Land use very high and haphazardly merged with Residential, they are non-conforming land uses, and has negative impact on surrounding. In Industrial units, there small worker works, variety of people from different background work there, some of them works on daily purposes, Causing social mix and lack of belongingness hence trigger the mentality to indulge in unsocial activities, such as Theft in Houses, Drugs, Snatching, negligence and other criminal activity.

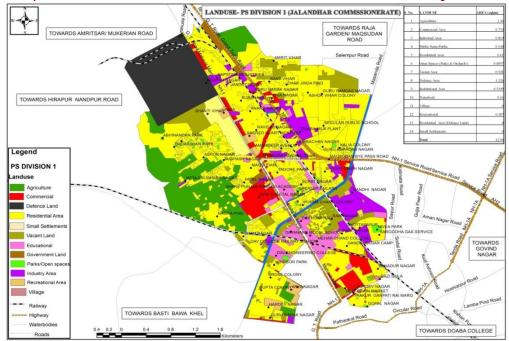


Line Graph 4: Shows the highly crimes occurred in PS Div. No. 1 of the Jalandhar Commissionerate Source: - Primary Calculation from Jalandhar Commissionerate Data.





ISSN 2348 - 8034 Impact Factor- 5.070



Map 2: Land Use of PS Division 1 Source: - Google Earth and Know Your App.

b. Neighborhood spaces: As the space circles in the areas comes under Division no. 1 of Jalandhar in which the citizens tend to monitor and supervise start to overlap with their neighbors, increasingly, public spaces are subject to local unofficial control, decreasing crime incidence. Taylor's model assumes that road activity rises depending on residential and commercial density. Neighborhoods of dense, blended use tend to boost pedestrian traffic while reducing the probability that occupants of the road will know each other. Similarly, Jacobs and Taylor define the relationship between land use trends and pedestrian activity. However, Taylor's model, however, differs from Jacobs in the way it views the roles of "outsiders" versus "regulars." for Taylor, as the prevalence of surprising faces increases, the sense of anonymity turns into extra pervasive.

Anonymity, in turn, leads to the withdrawal of those living in the neighborhood, reduces the radius of accountability held by inhabitants and decreases the inclination and efficiency of social control. Even if anonymous pedestrian traffic is viewed as "lawful," it promotes a feeling of insecurity and diminishes the readiness of citizens to use public space. Weakening social control tendencies among inhabitants in the neighborhood is followed by increased opportunities for victimization. In a context of increasingly absent guardianship (Felson2002; Felson and Cohen 1979), more road activity draws prospective offenders and victims together, increasing the danger of crime.

Moreover, according to Taylor, the combination of company and residential space creates gaps in territorial spatial allocation. When their companies are closed, owners will be less efficient in tracking the public space around their institutions. Unoccupied business establishments in the overlapping radius of liability generate interstices kept by the inhabitants. In turn, prospective offenders can exploit these weakly controlled spaces. Therefore, at greater concentrations, rises in residential and commercial concentrations are hypothesized as criminogenic to Taylor — a risk contrary to Jacobs 'expectation [8].

3.2 Police station division no. 2:-

The PS Div No. 2 area is situated at North West (towards centre) direction just before PS Div No. 1 (near the Kapurthala road and Patel chownk) as geographical direction on Jalandhar Commissionerate Map. It mainly covers the areas like as Adda Basti road, Jail road and Tagore Hospital etc. In this area the residential area is more, which is



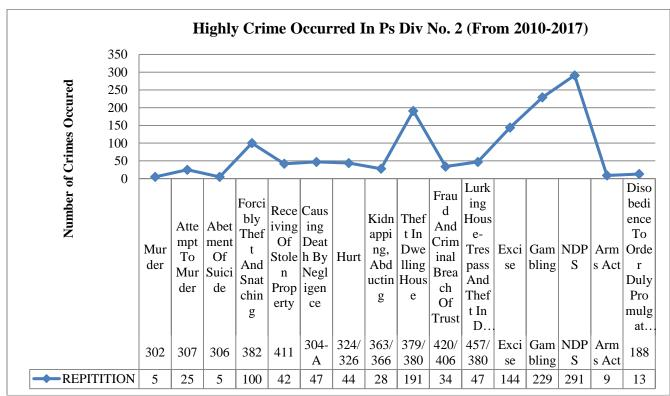


ISSN 2348 - 8034 Impact Factor- 5.070

near to 55 % of total area. The vacant area is present in between the residential areas which is mainly near to 3 % (shown in Map 3) and Open spaces (Parks and open areas) covers mainly 4 % area only. Commercial Land use covers mainly 10% from total area and 12 % area is covers with recreational areas land.

3.2.1. Analysis:-

- **a. Core area:** Narrow streets, congested environment, organic way of street pattern, more chaotic streets, commercial activity, and acting Regional Market invites many criminals for Theft and snatching is very high, due to sudden change of built environment. From Congested to the freeway Corridors gives motion to the snatchers and thieves to plot the crimes.
- **b. Educational Institutes:** They are potential population affected buy Drugs.
- c. Mixed use Streets: Inside the Residential areas there is mix uses are present in which as according to the expectations of Jacobs about the role of blended land use and the road activity it generates depend on the social organizational characteristics of urban groups. While Jacobs's claims on average that higher rates of road activity contribute to the development of knowledge networks and informal social control standards, emphasizing the interdependence of street activity and informal social control guidelines in public space oversight. The monitoring advantages of '' eyes on the road " are unlikely to translate into efficient social control without the expectation that others will support one in an intervention attempt. Similarly, shared expectations without the advantage of road activity and related tracking are likely to have less effect on street crime. Therefore, reduced rates of anonymity, more widespread casual networks of exchanges and commonly shared public space control standards are likely to amplify the advantages of road activity in crime control.

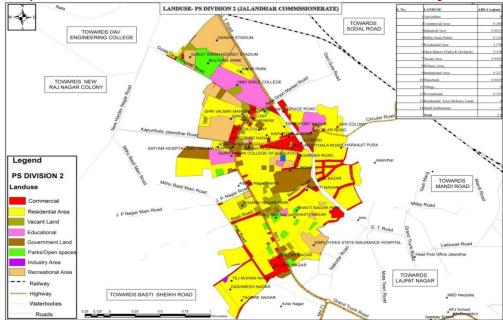


Line Graph 5: Shows the highly crimes occurred in PS Div. No. 2 of the Jalandhar Commissionerate Source: - Primary Calculation from Jalandhar Commissionerate Data





ISSN 2348 - 8034 Impact Factor- 5.070



Map 3: Land Use of PS Division 2 Source: - Google Earth & Know Your police App

In comparison, growing road activity in neighborhoods defined by minimal social control and stranger-dominated streets may face wider crime. Research has shown powerful connections between the socio-economic disadvantage of the neighborhood and social organization levels, networks, including informal social control standards, intergenerational linkages and support, and feasible exchange (Sampson et al. 1997; Sampson, More off, and Earls 1999). Given the reduced average social organization rates in socio-economically poor groups, the Jacobs model leads to expectations of less pronounced positive impacts of blended land use in these districts. Therefore, a significant objective of the present assessment will be to examine this prospective contingency by level of structural disadvantage in the effect of business and residential density. Despite its huge impact, the theoretical approach tests of Jacobs were comparatively restricted. Studies have shown that increased residential and commercial density is associated with increased pedestrian traffic (Frank and Pivo 1995; Kitamura, Mokhtarian, and Laidet 1997; Lund 2003; Shriver 1996). However, there is incipient and blended proof of the consequences of these variables for crime. Fowler (1987) examined the combination of neighborhood structure and physical design features that Jacobs recognized as preconditions for road, neighborhood and crime control. The results show that "physical diversity"—a measure that combines these characteristics — is favorably linked to neighboring and negative to crime, in line with the expectations of Jacobs (although neighboring is not linked to crime) [8].

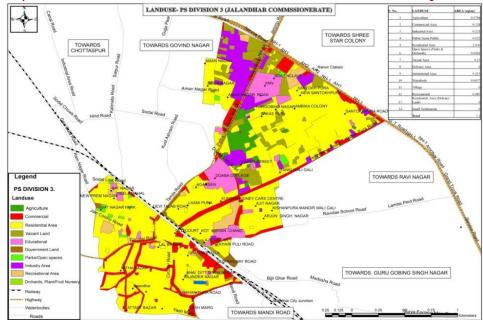
3.3 Police station division no. 3:-

The PS Div No. 3 area is situated at North-East Centre area of Jalandhar Commissionerate (towards centre) direction in between center of PS Rama mandi, PS Div no. 8, PS Div no. 2, PS Div no. 4 and PS Div No. 1 (when move from Yash marg and Main Jalandhar City to NH-1 Byepass road via Kishanpura road and passing the Jalandhar city Railway junction) as geographical direction on Jalandhar Commissionerate Map.

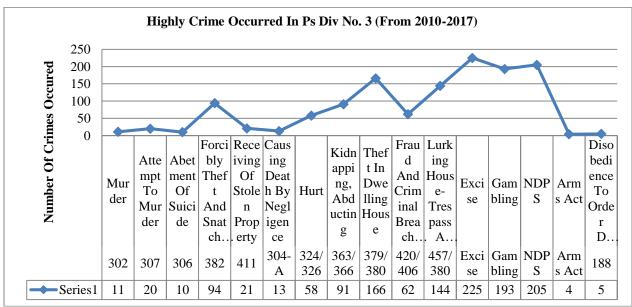




ISSN 2348 - 8034 Impact Factor- 5.070



Map 4: Land Use of PS Division 3
Source:- Google Earth & Know Your police App



Line Graph 6: Shows the highly crimes occurred in PS Div. No. 3 of the Jalandhar Commissionerate Source: - Primary Calculation from Jalandhar Commissionerate Data.

It mainly covers the areas like as Circular road, Kishan pura road and Aman nagar area etc.. In this jurisdiction the residential area is more, which is near to 63 % of total area. The Commercial land is 10% and the Industrial area near to 7 % along with 7% of Vacant land (shown in Map 4) and Institutional Land use covers mainly 6 % area. The mainly crimes were committed in area under PS Div no. 3 were low in 2010 but high in 2014 (Shown in line graph no. 9). The mainly crime activities were committed in this area Theft in dwelling units (379/380), Gambling and NDPS (related to drugs), Fraud-Breach of trust (420/406) and Excise related.





ISSN 2348 - 8034 Impact Factor- 5.070

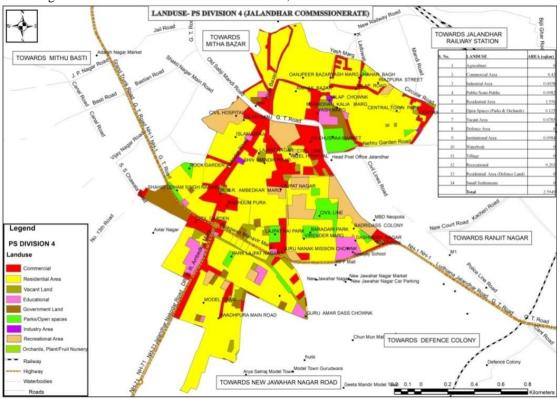
3.3.1. Analysis:-

a. Commercial area along to major streets gives more exposure and less chaotic situation on the major streets, but in the core area situation is not good, snatching theft still very high as due to sudden change of built environment. From Congested to the freeway Corridors gives motion to the snatchers and thieves to plot the crimes. According to Felson (1987) routine exercises would make wrongdoing open doors for the guilty party. Property violations are higher at spots where there are scattered shopping and strip business advancements. Business regions in urban communities have been observed to be inclined to robberies and burglaries while local locations are helpful for violations, for example, sexual offense and murders. Studies have likewise shown that kid sex offenses and adolescent wrongdoings are a lot higher close zones where secondary schools are found (Suryavanshi 2005). Theft at dwelling units are lesser. Death due to negligence is due to railway line (transportation) is unmanaged near the core.

b. Less open spaces: Creates more vulnerable area: Hotspots to the theft activity, helps criminals to hide between these dense areas.

3.4 Police station division no. 4:-

The PS Div No. 4 area is situated at South-West (towards centre) direction just near to or in between PS New Baradari and Div. no. 2 (when move from Ladowali via Milap road to NH-71 byepass) as geographical direction on Jalandhar Commissionerate Map. It mainly covers the areas like as Bhagwan Mahavir road, Naya Bazar, Milap road and Dr. BR Ambedkar marg etc. In this area the residential area is more, which is near to 60 % of total area.



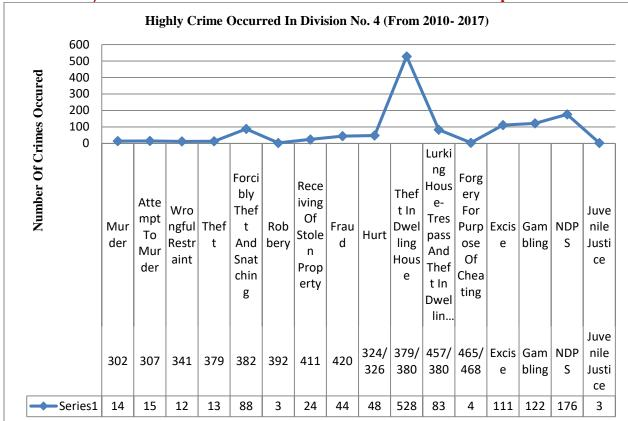
Map 5: Land Use of PS Division 4
Source: - Google Earth & Know Your police App.

The Recretional land use area is 8 % (shown in Map 5). The crimes were committed in this area under PS Div no. 4 were low in 2010 but high in 2014 (Shown in line graph no. 4). The mostly crimes were committed like as Theft (379/380), Gambling, Excise related crimes, NDPS and Hurt (324/236) etc.





ISSN 2348 - 8034 Impact Factor- 5.070



Line Graph 7: Shows the highly crimes occurred in PS Div. No. 4 of the Jalandhar Commissionerate Source: - Primary Calculation from Jalandhar Commissionerate Data.

3.4.1 Analysis:

a. Theft and robbery activity is very high, having Commercial and Residential activity the core area acting as regional market, attracts the regional population and different strata of population congregate in market space to access the services and Market, but it is also congested, streets are narrow as well as encroached. That attracts the criminal activities. Theft at housing dwelling, Forcibly theft and Snatching, Lurking House trespass and theft in dwelling house these are the major crimes here, also policing is very difficult, here proper arrangement of surveillances are more required.

b. Highest number of crime registered in this area.

The **commercial area** is not organized, core area is organically developed

c. Less open spaces: Creates more vulnerable area: Hotspots to the theft activity, helps criminals to hide between these dense areas.

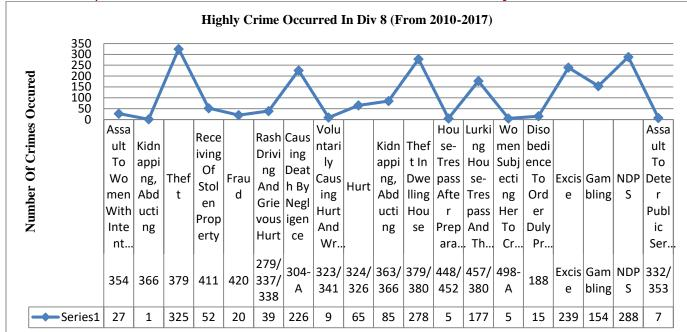
3.5 Police station division no. 8:-

The PS Div No. 8 area is situated at North & North-east (from the centre) direction adjoining with PS Ramamandi, PS Div no. 1 and PS div no. 3 as geographical direction on Jalandhar Commissionerate Map. It mainly covers the adjoining areas of NH-1 Pathankot Highwayroad, Tanda road and Amritsar Highwayup to the Jurisdiction of Jalandhar Commissionerate. In this area the residential area is more, which is near to 40 % of total area. The Industrial land use area is present 29% (shown in Map 6) and Vacant land covers mainly 13 % area.





ISSN 2348 - 8034 Impact Factor- 5.070

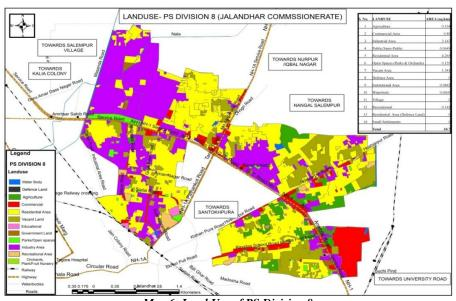


Line Graph 8: Shows the highly crimes occurred in PS Div. No. 8 of the Jalandhar Commissionerate Source: - Primary Calculation from Jalandhar Commissionerate Data.

3.5.1. Analysis:

Second highest crimes happen in this area in past years. City's outer profile area and major **NH passes** through that gives free movement to the drivers and opening of commercial areas and institution are on the major road and, so rash driving cases are high and causing death by negligence is also very high.

Residential area is abutting to the agriculture use, here increases the possibility of crimes like: theft, Lurking House trespass and theft in dwelling house and anti-social like gambling and NDPS.



Map 6: Land Use of PS Division 8 Source: - Google Earth & Know Your police App





ISSN 2348 - 8034 Impact Factor- 5.070

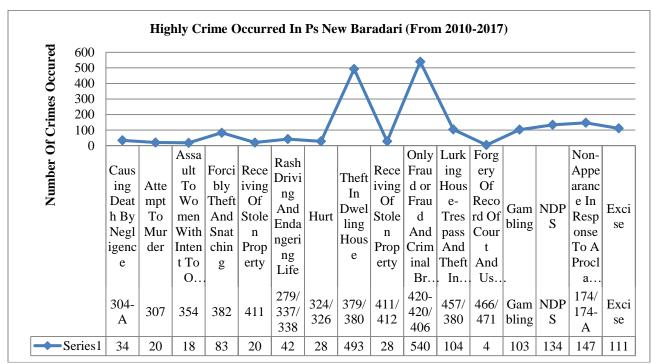
b Industrial land: In this area, there is a large scale of Industrial land use. Means there is an existing of migrated population in this area. For industries and factories, they mainly allow the cheap labor to come over there for work in the factories. In this portion of the Jalandhar Commisssionerate, people connect with distinct kinds of people who have no resemblance with each other. With the rise in urbanization, the crime issue rises. Indeed, the growing trend in urban offenses tends to upset the cities 'peace and tranquility and render them insecure to live primarily for females. In the present scenario, the urban crime issue becomes more complex because criminals are often sheltered by politicians, urban society bureaucrats and politicians. It primarily indicated that violent urban crimes like rape, assassination, abduction, dacoity, theft are more prominent in the nation's northern-central areas. In the north-central and peri-urban regions, even financial offences such as theft, cheating, and violation of confidence are focused.

3.6 Police station new baradari:-

The PS New Baradari area is situated at South-South West (towards centre) direction adjoining with the Rama mandi, PS Div no.4 and PS Div no.3 on Jalandhar Commissionerate Map. It mainly covers the areas like as New Court road, Kachehri roadCivil line road, Police line area and Ladowali etc. In this area the residential area is more, which is near to 43 % of total area. The PSP (Public-Semi Public) land use area is present 21% and Institutional land use covers 13% (shown in Map 7) and Vacant area covers mainly 5 % area. The mainly crime activity occur in this area is hurt (323/324), Theft in dwelling units (379/380), Excise related cases, Gambling and NDPS (related to drugs), Causing death by negligence (304-A).

3.6.1. Analysis:

a). Theft and robbery activity is very high, having Commercial and Residential activity the core area acting as regional market, attracts the regional population and different strata of population congregate in market space to access the services and Market, but it is also congested, streets are narrow as well as encroached. That attracts the criminal activities. Theft at housing dwelling, Forcibly theft and Snatching, these are the major crimes here, also policing is very difficult, here proper arrangement of surveillances are more required.

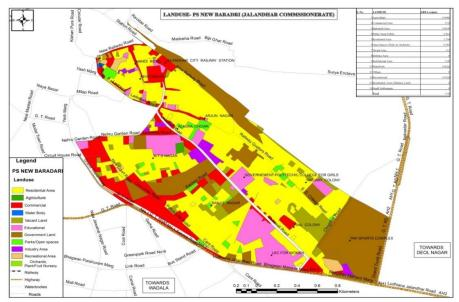


Line Graph 9: Shows the highly crimes occurred in PS New Baradari of the Jalandhar Commissionerate Source: - Primary Calculation from Jalandhar Commissionerate Data.





ISSN 2348 - 8034 Impact Factor- 5.070



Map 7: Land Use of PS New Baradari Source: - Google Earth & Know Your police App.

The commercial area is not organized, core area is organically developed

- **b.** Less open spaces: Creates more vulnerable area: Hotspots to the theft activity, helps criminals to hide between these dense areas.
- c. Accidents Hot Spot Areas: There are main vulnerable points and accidents hotspot areas in this region because of presence of educational institute on the both sides of the major sub arterial road like as LKC, KCL institute of management and technology and other schools along the main road. Which act as vulnerable points for accidents hot spots

3.7 Police station rama mandi:-

The PS Rama Mandi area is situated at South East (towards centre) direction on Jalandhar Commissionerate Map. It mainly covers the areas like as Rama Mandi, Dakoha, Ladhewali, Joginder Nagar and New Beant nagar etc. In this area the residential area is more, which is near to 51% of total area. The agriculture area is present 21 % (shown in Map 8) and Commercial land use covers mainly 7 % area only. The mainly crimes were committed in area under PS Div no. 1 were low in 2010 but high in 2014 (Shown in line graph no. 17). The mainly crime activity occur in this area is hurt (323/324), Theft in dwelling units (379/380), causing death by negligance (304-A), Gambling and NDPS (related to drugs).

3.7.1. Analysis: Rama Mandi area is situated near the outer periphery. There is haphazard and unplanned development, which is the main cause of crimes.

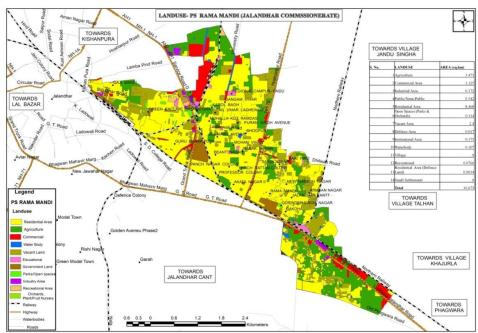
- a. Large availability of open spaces: Creates more vulnerable area: Hotspots to the theft activity, helps criminals to hide between these open spaces behind the bushes and vegetation areas. It also influences the druggists and drunkard peoples to come over there for taking drugs and alcohol which make the positive cells dead in the mind of these peoples, which tends to increase the criminal activities like as theft, theft by dwelling units and assault to women by the criminals. Also there are not updated security measures which cause many theft incidents.
- **b.** Long Road Corridor: Two Straight Corridors of road network in this part gives freeway movement, without proper Road ROW maintenance and direct opening of these Farms, Resorts and residential areas on this road



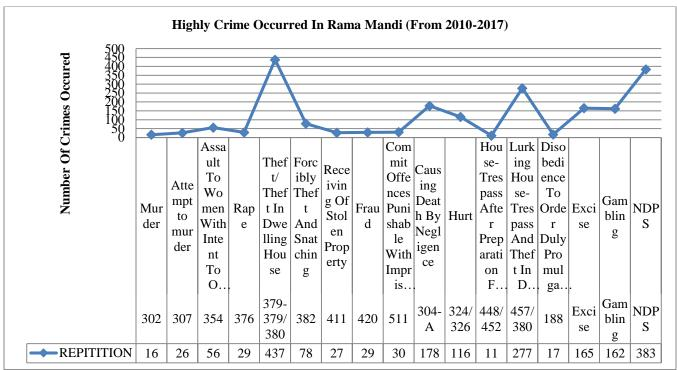


ISSN 2348 - 8034 Impact Factor- 5.070

creates problem of Speeding of vehicles and invites accidents and other mis-happenings like as causing death by negligence and NDPS activities.



Map 8. Land Use of PS Rama Mandi Source: - Google Earth & Know Your police App



Line Graph 10: Shows the highly crimes occurred in PS Rama Mandi of the Jalandhar Commissionerate Source: - Primary Calculation from Jalandhar Commissionerate Data.





ISSN 2348 - 8034 Impact Factor- 5.070

IV. CONCLUSION

Quick and uncontrolled growth of urban areas is sine qua non to the urban crime upsurge. In the case of Jalandhar Commissionerateare as, an important connection between urban crime and urban planning was noted and deficiencies in growth on the one side, urban crime and neighborhood socio-economic features on the other. It can also be found that the frequency and distribution of urban offenses are closely related to disadvantages in urban planning and development.

Security, security and justice issues are often outside municipal governments 'jurisdictions. This obviously slows down activities aimed at preventing and reducing crime. Therefore, it is the responsibility of central officials (who exercise authority and decision in this regard) to collaborate, assist and include municipal officials in town crime prevention and control strategies. Urban security and security policies should address significant issues such as gender and poverty with a focus on at-risk people, including urban poor, females and young people who are most susceptible to these offences. Coordinated attempts need to be made to promote revision, upgrading and compliance with urban planning laws to guarantee appropriate access to neighborhoods in an effort to curb the widespread incidence of crime.

Mainly there are many types of crime related problems in relation with the existing land use of Jalandhar Commissionerate City 1, which cause the repetition of crime or same type of crime in that specific area. It is very important for our administration to focus on that root causes in relation with physical environment and land uses to cover the crime hot spot areas. There is an urgent need to set the resources & information sources of police department like as City Thana Police, Chowki units, CIA, Defence /security, Patrolling force (Car and Bikes i.e PCR), Mukhbir (Human being as Source of information) in the city with proper planning of their requirement as on specific areas accordingly the pre analysis of crime data of that specific areas along with its root causes and their further chances of happening of the some specific crimes because of their existing surrounding physical environment and land use type.

Secondly as based on the analysis in this study, it is observed that there is a need for sound urban planning at the core of it, which provides space for coordinated growth. Such planning provides space for the growth of accessible and secure neighborhoods and increased various possibilities for urban people. While infection and crime impact in the most towns to some extent, congestion is an issue everywhere. The city of Jalandhar city has traffic jams that can be as serious as those of Ludhiana city and Amritsar city area. In fact, without adequate leadership, these crime as well as traffic issues can readily worsen as the growth of haphazard development and inadequate land use type in the city. There is an important need to focus on this for reducing or controlling the criminal activities and other problems related to crime in fast growing cities like as Jalandhar.

V. ACKNOWLEDGEMENT

The author thankfully acknowledges the name of Sh. PK Sinha (IPS), Commissioner of Police (Jalandhar Commissionerate) for providing the Crime data from February 2010-2017 for the Purpose. The author also thankful to the ADCP Security and Headquarter Sh. Gautam Singal (PPS) for providing his great assistance, guidance and support in this research.

REFERENCES

- 1. Han, J., Kamber, M., Tung, A.K.H, "Spatial Clustering Methods in Data Ming: A Survey", Geographic Data Mining and Knowledge Discovery, pp. 1–29. Taylor & Francis, Abington, 2001.
- 2. Haggett P, A.D.Cliff, A.Frey, "Location Analysis in Human Geography2: Locational Methods", John Wiley, New York, 1977.
- 3. ShyamVaranNath, "Crime Pattern Detection Using Data Mining", International IEEE/WIC/ACM Conference on Web Intelligence and Intelligent Agent Technology Workshops, 2006.
- 4. Brown Mary Maureen & Brudney Jeffrey L., "Learning Organizations in the Public Sector? A Study of Police Agencies Employing Information and Technology to Advance Knowledge". Public Administration Review 63 (1), 30-43, 2003.
- 5. Taylor, Ralph B., E. Kurtz, and B. Koons. (1994). "Block-level Connections Between Land Use Arrangements, Physical Deterioration, and Crime." Paper presented at the Third International Meeting on Situational Crime Prevention, Rutgers University, Newark, NJ, June.





ISSN 2348 - 8034 Impact Factor- 5.070

- 6. Taylor, Ralph B., and S.A. Shumaker. (1990). "Local Crime as a Natural Hazard: Implications for Understanding the Relationship between Disorder and Fear of Crime." American Journal of Community Psychology 18:619–642.
- 7. Ralph B. Taylor, Adele V. Harrell. (1996). "Physical Environment and Crime" U.S. Department of Justice, Office of Justice Programs, National Institute of Justice." P- 1.
- 8. Christopher R. Browning, Reginald A. Byron, Catherine A. Calder, Lauren J. Krivo, Mei-Po Kwan, Jae-Yong Lee, and Ruth D. Peterson (2010), "Commercial Density, Residential Concentration, and Crime: Land Use Patterns and Violence in Neighborhood Context", Journal of Research in Crime and Delinquency 47(3) 329-357, Reprints and permission:, sagepub.com/journalsPermissions.nav, DOI: 10.1177/0022427810365906.
- 9. Han Yue, Xinyan Zhu, Xinyue Yeand Wei Guo, 2017, "The Local Colocation Patterns of Crime and Land-Use Features in Wuhan, China", ISPRS Int.J. Geo-Inf. 2017, 307; doi:10.3390/ijgi6100307, www.mdpi.com/journal/ijgi.
- 10. Edward Glaeser and Helen Sims, "Contagion, crime, and congestion: overcoming the downsides of density", May 2015, in IGC Growth brief.
- 11. Jude Ndzifon Kimengsi I, IsofaNdam, "Spatial Variations and Planning Implications of Urban Crimes in the Bamenda Metropolis of Cameroon", Landscape Architecture and Regional Planning 2017; 2(4): 89-98, http://www.sciencepublishinggroup.com/j/larp, doi: 10.11648/j.larp.20170204.11.

